
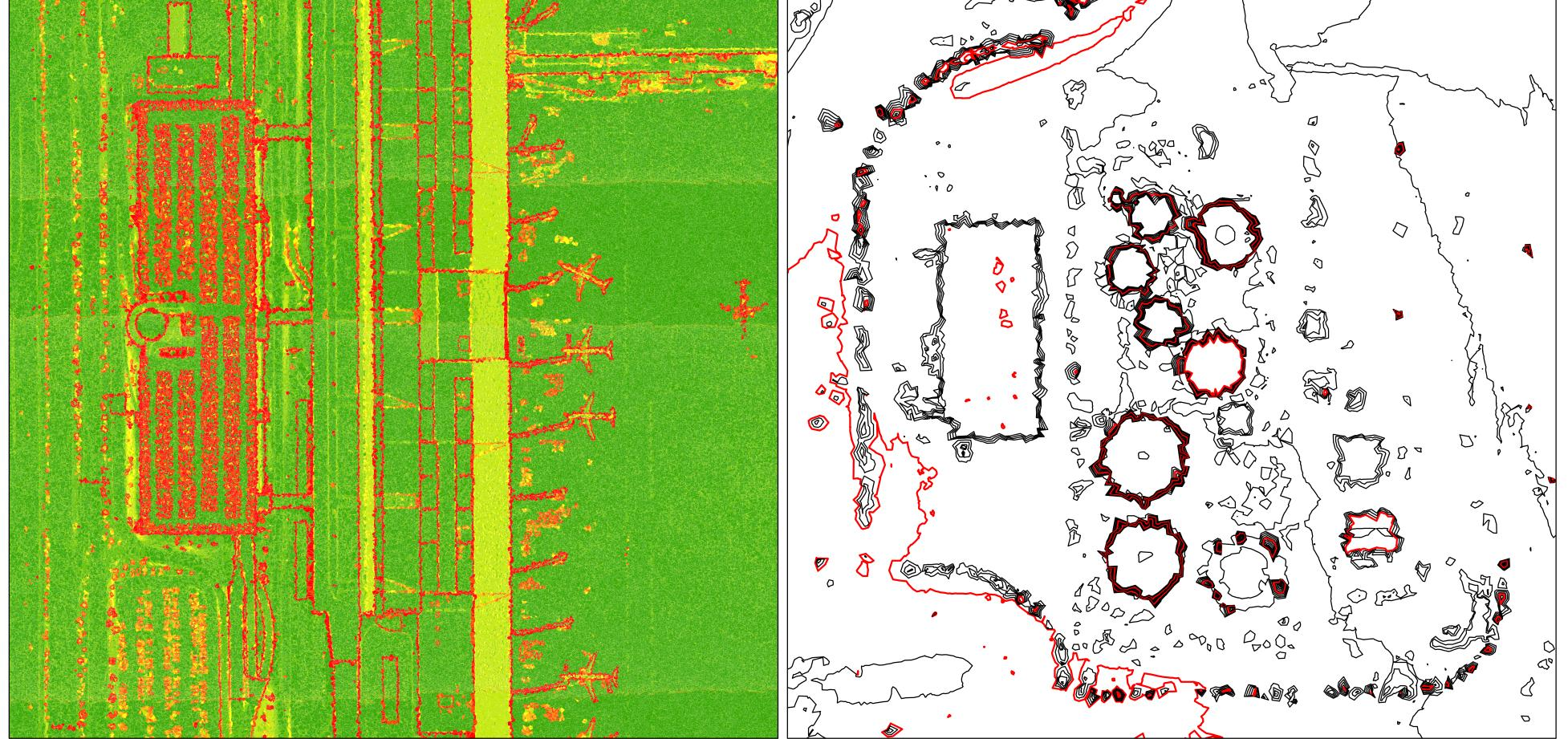

LIDAR AIRFIELD VISUALIZATION -DATA FRACTAL DESIGN







Created by Sonya Wilson, GISP Clark County Department of Aviation 5/1/17 ArcGIS Desktop 10.5